
Northern Rocks

The North Pennines Festival of Geology and Landscape

24 May – 8 June 2008

In celebration of European Geoparks Week











Northern Rocks 2008

Welcome to the fifth annual festival in celebration of the internationally recognised geology and landscape of the North Pennines Area of Outstanding Natural Beauty (AONB) and UNESCO European & Global Geopark.

How to book

Pre-booking is essential for many events. Look out for the **B** symbol. Telephone the AONB Partnership Staff Unit for more information and to make bookings (unless otherwise stated):

- AONB Partnership Staff Unit Tel: 01388 528801 (Mon to Fri during normal office hours, answerphone at other times)
- Events with a charge are either 'pay on the day' or 'pay in advance'. When you book through the AONB Staff Unit we will advise you on payment details. Unless otherwise stated events are booked and paid for through the AONB Staff Unit
- Once you've booked, please refer to the brochure for event start times and locations. We will not be sending out confirmation letters
- If you haven't booked for an 'Advance booking only' event please don't turn up on the day

Public transport

Some of the events in Northern Rocks are accessible by public transport. Call Traveline on 0871 2002233 or visit www.traveline.org.uk

Guided walks

The walks in the programme have been graded:



- Easy suitable for most people. Easy, comfortable walking, may be some stiles
 - Moderate typically a country walk with some hills, stiles and muddy paths. Boots advisable
 - Hard hill walks with steep, strenuous climbs. Rough moorland. Boots essential

Events for families/age guide

Events specifically designed for children are marked with the symbol. You will find further information on ages that specific events are aimed at (in relation to content) in the 'Age' section. The symbol 16+ is used on events that are considered too strenuous for under 16s – principally longer hill walks. Please note that this year the underground tours are for 18 years and over. For events where dogs are allowed, please keep them on a lead. If in doubt please ring the AONB Partnership Staff Unit on 01388 528801 for further advice.

A joint venture

Northern Rocks 2008 has only been possible through the close co-operation of the following organisations and individuals:

Dr Iain Boulton, Dr Margaret Bradshaw, British Geological Survey, Clive Crossley, Durham County Council, Durham University, East Cumbria Countryside Project, Friends of Killhope, Harehope Quarry Project, Mike Hyrbik, Killhope – the North of England Lead Mining Museum, Lapwing Crafts, Roger Morris, North Pennines AONB Partnership Staff Unit, North Pennines Heritage Trust, The Russell Society, Dr Bob Symes, Talkin Tarn Country Park, Twisted Digits UK, Weardale Community Partnership, YHA Dufton, Brian Young

Picture credits: Geological illustrations by Elizabeth Pickett (NPAP); cartoons by Marcus Byron; photographs are @NPAP unless otherwise credited.



Rockworks

The North Pennines AONB became Britain's first European Geopark in 2003 and was one of the founding members of the UNESCO Global Geoparks Network a year later. The Northern Rocks Festival is part of a four year, £600K programme of work, known as Rockworks, which started in 2005. The aim of Rockworks is the interpretation and conservation of the world-renowned geological heritage of the North Pennines and to use it to support sustainable development.

Rockworks is funded by the Heritage Lottery Fund, Natural England, CDENT and LEADER+ and includes a wide range of projects and initiatives linked to the UNESCO Geopark status:

- Rock Detectives geology clubs for children aged 6 to 12
- Wheels to the Wild Cycle Route discover the geology and landscape of the North Pennines by bike. The guide is available from local shops, attractions, information centres and the AONB Partnership Staff Unit
- Rockwalks and events walks and events with a geological theme, running through the year. These are part of the AONB Events Programme, as listed in the North Pennines Pocket Guide (see page 14)
- **Displays and trails** site-based interpretation and geological trails
- Educational resources Rock Boxes, activities and teaching materials
- Books a series of publications on the area's geology and landscape
- Training events workshops to help community groups and land managers understand their local geological heritage
- Study programmes indoor and field-based opportunities for local people (see below)

For more information on the Rockworks project contact the AONB Partnership Staff Unit on 01388 528801 or info@northpenninesaonb.org.uk

Study Programme 2008 – Geology and Landscape of the North Pennines

Following the success of the 2007 course, local geologist Brian Young will lead a similar series of evening talks and field visits on behalf of the AONB Partnership in 2008. Running over eight weeks this autumn, the course will explore the geology and landscape of the North Pennines. We haven't finalised dates and a location yet but call the AONB Partnership on 01388 528801 with your details and we will send you further information when it is available.

International Year of Planet Farth

Splanetearth 2008 is International Year of Planet Earth, as declared by the United Nations (www.yearofplanetearth.org). This year of events and activities has the slogan 'Earth Sciences for Society' and aims to promote understanding of Earth science and sustainable use of Earth materials. The European Geopark Network is a partner in this International Year, and Northern Rocks 2008 is the North Pennines' contribution to the celebrations.

Northern Rocks 2008 The programme at a glance

Event name	Date	Туре	Page
Molecules, Minerals, Matter	Sat 17 May – Tues 30 Sept		6
Underground Exposure	Sat 24 May	**	6
The Stratigraphy of the North Pennines	Sat 24 May	Q	6
Geology of Smallcleugh Flats	Sun 25 May	<u>m</u> e	6
Burtreeford and Back!	Sun 25 May	★	7
Rocks and Landscape in Fabrics and Fibres	Sun 25 May	*	7
South Tyne Tour	Mon 26 May	£	7
It Rocks!	Mon 26 May	* 9 *	7
Across to the Nick	Tues 27 May	£	8
Element-ary My Dear Watson!	Wed 28 May	4 &	8
Rock and Fossil Fun	Wed 28 May	*	8
Exploring Cold Fell and New Water	Thurs 29 May	£	8
Getting to Know Rocks and Minerals	Thurs 29 May	**	9
Lead Pipes, Brass Knobs and Toothpaste	Thurs 29 May	Q	9
Rock Safari	Fri 30 May	* 🛎	9
The Railway at the Top of the World	Fri 30 May	£	9
Geology of Carrs Mine	Sat 31 May	≜ ¥	9
A Walk in the Woods at Allen Banks	Sat 31 May	£	10
Touching the Rock	Sun 1 June	∲ 👸	10
Nenthead - Past Lives and Landscapes	Sun 1 June	大圆	10
Make Your Own Fossil	Sun 1 June	* *	10
Fossil Foray	Sun 1 June	* ७ %	10
A Bit of Brough	Mon 2 June	£	11
Lead and Silver Mining Heritage of Blanchland	Mon 2 June	£	11
Hushes and Gutters – Exploring Hudeshope	Tues 3 June	£	11
Rocks and Landscape of Cronkley Fell	Wed 4 June	₹	11
Three Waterfalls Walk	Thurs 5 June	£	12
The Mines and Miners of Allenheads	Thurs 5 June	£	12
Magnificent Minerals	Thur 5 – Sat 7 June	\$ Q ∱	12
Explore the Nent Valley	Fri 6 June	£	12
A Lead Mining Legacy	Fri 6 June	À	12
Killhope Rocks – Family Geology Weekend	Sat 7 – Sun 8 June	□Q	13
Journeys All Over the World	Sat 7 June	** ** * * * * * * * * * * * * * * * *	13
Plants and Rock on Widdybank Fell	Sun 8 June	**	13
Kids' Spar Box Workshop	Sun 8 June	* 🖔	13

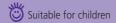
Key to symbols used in the listings





A Rock climbing

















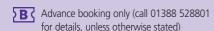




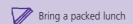




Other info

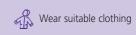


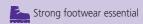












See the map on the inside of the back cover for event venues. Most of the guided walks are 'Advance booking only' - start times and locations are given in the brochure.



Northern Rocks 2008

May

Sat 17 May – Tues 30 Sept 10.30am – 5pm

Molecules, Minerals, Matter

Killhope Lead Mining Museum/Jane Foale – Artist in Residence

Inspired by the outstanding mineral galleries at Cliffe Castle Museum, Keighley, West Yorkshire, Jane Foale's strikingly original works are displayed alongside Killhope's own unique collections of minerals and spar boxes. This exhibition is part of a year-long Artist's Residency at the Museum.

Venue Killhope, the North of England Lead Mining Museum [NY 826 430]

Cost Normal Killhope charges apply

⚠ No need to book – just turn up!







Sat 24 May 9.30am – 6pm 🝂 💥 Underground Exposure

Mike Hyrbik – Local Mine Explorer and Photographer/North Pennines Heritage Trust Under the expert guidance of Mike Hyrbik, a local mine explorer and photographer, discover how to interpret mine workings and geology through photography underground. Venue Nenthead Mines Heritage Centre [NY 781 436]

Distance/duration/grade 5 miles (8km)

/8.5hrs/Hard

Cost £25 – includes insurance and one year's membership of NPHT. Pay in advance

Age 18 years +



⚠ Bring a compact digital camera and tripod. Includes some crawling through small tunnels, and walking through water. Bring wellingtons, warm clothing, overalls or old waterproofs and a rucksack. Lamps and helmets provided



Sat 24 May 9.30am – 4pm The Stratigraphy of the North Pennines: A New Look at an Old Friend

Killhope Lead Mining Museum/Friends of Killhope Take a more in-depth look at one aspect of the geology of the North Pennines with this series of talks. Find out about the latest research and discuss it with expert geologists. Ideal for those with some knowledge of the area's geology. Venue St John's Chapel Town Hall INY 885 3791

cost £7.50 in advance, £8.50 on the day – advance booking preferred but not essential.

Age Adults (16 years +)



▲ Lunch and refreshments included



Sun 25 May 10.30am – 4.30pm Geology of Smallcleugh Flats

North Pennines Heritage Trust

A guided introduction to the mineralisation and structure of the Smallcleugh Flats.

Venue Nenthead Mines Heritage Centre [NY 781 436]

Distance/duration/grade 1½ miles (2.5km)

/6hrs/Hard

Cost £8 – includes one year's membership of NPHT (current NPHT members free). Pay in advance

Age 18 years +



⚠ Includes crawling and scrambling through small tunnels and walking through water up to 70cm deep. Bring wellingtons or boots, warm clothing, waterproofs and a small pack for lunch. Lamps and helmets provided



Sun 25 May 11am – 4pm Burtreeford and Back: Upper Weardale's Geology

Durham County Council

Ascend from St John's Chapel to Race Head in this introduction to the geology of Upper Weardale. Find out how the area's rocks and minerals have been exploited through mining and quarrying, and visit the famous Burtreeford Disturbance.

Start **St John's Chapel Town Hall** [NY 885 379]

Distance/duration/grade 6½ miles (10.5km) /5hrs/Moderate

Cost £2.50 per walker (no

concessions), family ticket for £7.50 (2 adults and up to 3 children under 12). Pay on the day

Age 11 years +





Sun 25 May 10am – 4pm Rocks and Landscape in Fabrics and Fibres

Lapwing Crafts/North Pennines AONB Partnership Using the North Pennines landscape and its rocks, fossils and minerals as inspiration, join local textile artists Caroline Mann and Cheryl Jackson for a creative day interpreting the landscape with felt, silk papermaking and the traditional craft of hooky & proggy.

Venue YHA Langdon Beck [NY 860 304]. Please car share if possible and park considerately.

Cost £15 (pay in advance) plus £7 for materials (pay on the day)

Age Adults and children (5+). Children must be accompanied by adult



⚠ No previous experience necessary. We will be using an iron and detergent. Please bring an old towel (for felt-making), and if you have any fabrics you'd like to use for hooky & proggy7 please bring these along, with needles, thread and sharp scissors if you have them. Tea and coffee provided. Please bring £7 per person for materials.



Mon 26 May 10.30am – 4.30pm 🛠 South Tyne Tour

Brian Young – Local Geologist

The upper reaches of the South Tyne valley contain some fine, and often overlooked, landscape gems. Geologist Brian Young will show us how to read today's rocks and landscapes to reveal what this part of the world was like over 300 million years ago.

Start Garrigill village green, outside pub [NY 745 415]

Distance/duration/grade 9 miles (14km)

/6hrs/Moderate

Cost FREE

Age 11 years +





Mon 26 May 2pm – 4pm It Rocks!

ල ***** ම්

Twisted Digits UK/North Pennines AONB Partnership

Enjoy an original puppet and animation show and short walk based on the area's rocks and landscape, followed by a puppet-making workshop. Fun for all the family! Venue Bowlees Visitor Centre [NY 907 282]

£1 per extra person. Pay in advance

Distance/duration/grade ½ mile (1km)/2hrs/Easy
Cost £5 per family (up to 5 people).



Dress to get messy!







■ Underground tour





Rock climbing







Advance bookings only



Suitable for children





Wed 28 May 11am – 3pm 👋 📯 **Element-ary My Dear** Watson! A Workshop in Mining Ecology and **Geochemical Surveying Techniques**

Dr Iain Boulton - Environmental Scientist Join Dr Iain Boulton for a day on the River Nent to discover the continuing impact of past mining activities on the North Pennines. Learn a range of practical techniques to measure and monitor the geological, chemical and ecological effects of mining on the environment and people.

Start Nenthead Mines Heritage Centre car park [NY 781 436]

Distance/duration/grade 2 miles (3km)/4hrs/Moderate

Cost FREE

Age 11 years +









Tues 27 May 9am - 5pm **Across to the Nick**

North Pennines AONB Partnership Discover geology, landscape and wildlife between Cow Green Reservoir and Dufton, via the spectacular High Cup Nick. Enjoy this fantastic, linear, high-level expedition. Includes minibus transport from Dufton to start of walk at Cow Green.

Meet Dufton village car park [NY 689 2491

Distance/duration/grade 11 miles (17km)/8hrs (inc. travel)/Hard Cost £6 (inc. travel). Pay in advance



♠ Once started the full walk must. be completed – there is no short cut! Full hill walking kit required

Wed 28 May 1.30pm - 3.30pm **Rock and Fossil Fun at Talkin Tarn**

East Cumbria Countryside Project/Talkin Tarn Country Park

Fun craft-based activities for 5 to 12 year olds. Make fossil casts and build your own erupting volcano. Dress for mess!

Venue Talkin Tarn Country Park (Education Cabin), nr Brampton [NY 544 592] (pay & display car park)

Age Children must be accompanied by an adult throughout event



⚠ No need to book - just turn up! Refreshments available in tea room.

Thur 29 May 10am – 4pm **Exploring Cold Fell and** New Water in Geltsdale

East Cumbria Countryside Project

A wonderful linear walk in the guiet Geltsdale hills, climbing Cold Fell and visiting New Water. A great opportunity to explore the landscape and heritage of this remote corner of the North Pennines. Includes minibus transport from Hallbankgate to start of walk at Newbiggin. Start Hallbankgate, outside Belted

Will pub [NY 580 596]. Please park considerately (small car park and roadside)

Distance/duration/grade 9 miles (14km)/6hrs/Hard

Cost £6 (inc. travel). Pay in advance



⚠ Full hill walking kit required. Rough moorland walking in places. Once started the full walk must be completed - there is no short cut!











W Workshop











Thur 29 May 11am – 4pm 4 Getting to Know Rocks and Minerals

Killhope Lead Mining Museum/Brian Young – Local Geologist

Enjoy a hands-on day in and around Killhope. Geologist Brian Young will show us how to spot the area's rocks and minerals and how this can add so much more to enjoying the countryside. After an introductory session inside we'll spend the rest of the day outdoors looking at the local rocks and minerals.

Venue Killhope, the North of England Lead Mining Museum

[NY 826 430] Distance/duration/grade ½ mile

(1km)/5hrs/Easy Cost Normal Killhope charges apply Age Adults and older children



A Bring packed lunch or visit the Killhope café

Thur 29 May 7.30pm – 9pm Clead Pipes, Brass Knobs and Toothpaste

Brian Young – Local Geologist

Have you ever wondered where some of our everyday objects come from? Surprisingly, many begin life in the rocks and minerals that make up the North Pennines. Come along and hear Brian Young outline why you might like to think of the North Pennine dales when you run a bath, open the fridge, read a magazine or even brush your teeth!

Venue Dales Centre, Stanhope [NY 996 393]

Cost FREE

Age 11 years +



⚠ No need to book – just turn up!

Fri 30 May

11am – 12 noon and 2pm – 3pm **Rock Safari**

North Pennines Heritage Trust

Hands-on geology! Search a dry riverbed for rocks and minerals left behind by Victorian miners. Staff will be on hand to help with identification in this excellent introduction to geology for all the family.

Venue Nenthead Mines Heritage

Venue Nenthead Mines Heritage
Centre [NY 781 436]

Cost Normal Nenthead Mines charges apply, children free Age 5 years +



▲ No need to book – just turn up!



Fri 30 May 10am – 4pm The Railway at the Top of the World – The Rookhope-Middlehope Railway

Dr Iain Boulton - Environmental Scientist

Dr lain Boulton will help us explore the route of the highest standard gauge railway line ever built in England. Surrounded by some of the best views in the North Pennines we'll discover the history of this famous mining area. There's treasure in the ground – but there's also treasure on top! Start Rookhope Village Hall car

park [NY 938 429]

Distance/duration/grade 4 miles (6km)/6hrs/Moderate

Cost FREE

Age 11 years +





Sat 31 May 10.30am – 4.30pm As Geology of Carrs Mine – Beyond the Show Mine!

North Pennines Heritage Trust

A guided trip to the rarely visited levels of Carrs Mine to look at some well preserved remains of large mineral workings. Includes a 30 minute talk at the start.

Venue Nenthead Mines Heritage Centre [NY 781 436]

Distance/duration/grade 1 mile
(1½km)/6hrs/Moderate
Cost £8 – includes one year's
membership of NPHT (current NPHT
members free) Pay in advance
Age 18 years +



Includes crawling and scrambling through small tunnels, walking through water up to 30cm deep and climbing some ladders. Bring wellingtons or boots, warm clothing, waterproofs and a small pack for lunch. Lamps and helmets provided









Underground tour











Advance bookings only



Suitable for children



Sat 31 May 2pm - 4.30pm A Walk in the Woods at **Allen Banks**

North Pennines AONB Partnership Discover the National Trust's spectacular valley in the heart of Tynedale. Amongst beautiful woodlands we'll see evidence of ancient deltas, tropical seas and vast ice sheets.

Start National Trust car park at Allen Banks [NY 798 640] (pay and display)

Distance/duration/grade 2 miles

(3km)/2.5hrs/Easy Cost FREE

Age 8 years +



∧ No need to book – just turn up!



Sun 1 June 1pm – 4pm Nenthead - Past **Lives and Landscapes**

Roger Morris - Local Historian

In this guided walk and visit to an exhibition, Roger Morris will introduce us to Isaac Holden's family, who made their mark on the North Pennines and beyond. The survival of many historic features around Nenthead helps bring the past to life. Enjoy a leisurely stroll back to the 1800s with time for a cup of tea at the end of the walk. **Start Nenthead Mines Heritage**

Centre [NY 781 436]

Distance/duration/grade 4 miles (6.5km)/3hrs/Moderate

Cost FREE

Age 11 years +



No need to book - just turn up!



Sun 1 June 1pm – 4.30pm 📸 **Make Your Own Fossil**

Killhope Lead Mining Museum

Come along to Killhope and have fun making your own fossil. All materials provided.

Venue Killhope, the North of England Lead Mining Museum [NY 826 430]

Cost £1.50 per child plus normal Killhope charges. Pay on the day Age 5 - 10 years



No need to book - just turn up! Dress to get messy!



Sun 1 June 2pm – 4pm 🌟 👸 🛞 Fossil Foray

Harehope Quarry Project



Come and discover the rocks and fossils of Harehope Quarry. Make Plaster of Paris fossils (materials provided) and dig for fossils in our

'Georium'!

Venue Harehope Quarry, near Frosterley [NZ 038 365]


Cost £2 per child. Pay on the day Age Under 8s must be accompanied by an adult



Dress to get messy! Refreshments available. No need to book - just turn up!

June

Sun 1 June 10am - 3.30pm & **Touching the Rock**



Have a go at rock climbing and abseiling with a fully qualified instructor. Suitable for beginners and all climbing and safety equipment provided. A great way to look at rocks from a different view point! Meet Appleby Broad Street car park [NY 685 204]. Car share to craq Duration 5½hrs

Cost £6 (inc. equipment). Pay in advance

Age 9 years +. Under 18s must be accompanied by an adult



★ Half mile walk to crag. Bring outdoor clothing and waterproofs loose fitting is best



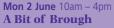


↑ Important information



Wear suitable clothing





North Pennines AONB Partnership Join us for a circular walk from Brough to explore the beautiful landscape and geological foundations of this southern corner of the North Pennines Find out how tropical seas, ice sheets, water and people have shaped the landscape. Start Brough, centre of village near clock tower [NY 794 146]

Distance/duration/grade 6 miles (10km)/6hrs/Moderate Cost FREE

Age 11 years +





Mon 2 June 2pm – 5pm The Lead and Silver **Mining Heritage of** Blanchland

Clive Crosslev - Local Historian and Conservationist

An exploration of the ancient lead mining heritage of Blanchland and how it has influenced the character of the village and surrounding settlements.

Start Blanchland village car park [NY 964 504]

Distance/duration/grade 3 miles (5km)/3hrs/Moderate Cost FREE

Age 8 years +



Tues 3 June 10.30am – 4.30pm 🥻 **Hushes and Gutters** – **Exploring Hudeshope**

Killhope Lead Mining Museum/Brian Young -Local Geologist


Ian Forbes of Killhope Museum and local geologist Brian Young invite you to join them on an exploration of the rich variety of rocks, landscape and mining remains in one of the most important former centres of North Pennine lead mining. Start Middleton-in-Teesdale, Tourist Information Centre INY 947 2551

Distance/duration/grade 6 miles (10km)/6hrs/Moderate

Cost FREE

Age 11 years +







Wed 4 June 10am - 5pm On Top of the World -The Rocks and Landscape of Cronkley Fell

Brian Young – Local Geologist Explore some of the least visited, but most interesting, parts of the Whin Sill and its associated rocks on Cronkley Fell. With geologist Brian Young see some of the classic features of the area as well as some fascinating new discoveries. Weather permitting, we'll see great views, great rocks and some

Start Hanging Shaw car park, Forest-in-Teesdale [NY 867 298] Distance/duration/grade 7½ miles (12km)/7hrs/Moderate-Hard Cost FREE

Age 11 years +

wonderful plants.

B A A M

A Full hill walking kit required







■ Underground tour













Advance bookings only



Suitable for children





Thur 5 June 9.30am – 5pm **Three Waterfalls Walk**

North Pennines AONB Partnership

A linear walk along the Pennine Way, past the spectacular waterfalls of Cauldron Snout, High Force and Low Force. Find out how the Whin Sill formed and discover the area's unique habitats and mining heritage. Includes minibus transport from Bowlees to start of walk at Cow Green.

Start Bowlees Visitor Centre [NY 907 282]


Distance/duration/grade 9 miles (14km)/7.5hrs (inc. travel)/Hard Cost £4 (inc. travel). Pay in advance







Full hill walking kit required



Thur 5 June 2pm - 6pm The Mines and Miners of Allenheads

Clive Crossley – Local Historian and Conservationist A walk around and above Allenheads, exploring the mining, processing and smelting of lead ore and the harsh conditions of life for the mining families.

Start Allenheads Heritage Centre [NY 859 453]. Please park in village car park across road from pub Distance/duration/grade 4 miles (6.5km)/4hrs/Moderate Cost FREE Age 8 years +

B & L

Thur 5 - Sat 7 June Magnificent **Minerals**

10:Q X

YHA Dufton

Spend a couple of days discovering the area's fantastic minerals, mines and archaeology. There will be slide shows on Thursday and Friday evenings and a trip down Kirkby Thore gypsum mine on Friday. On Saturday, head for the fells to discover minerals and explore Silver Band Mine. Pick from a menu of events or stay the whole weekend! Venue YHA Dufton [NY 688 251] Cost For further details on events, costs and accommodation contact **Dufton Youth Hostel** Age Adults (16 years +)

BContact YHA Dufton to book on 0870 7705800 (dufton@yha.org.uk)



available at hostel. Bring waterproofs, walking boots and head torch. Reasonable level of fitness required

Fri 6 June 10.30am – 4.30pm

Explore the Nent Valley

Brian Young – Local Geologist

Local geologist Brian Young will take us on a linear walk along the Nent Valley looking at rocks and minerals, exploring the shape of the hills and looking at the remains of the mineral riches that made the area world famous. Includes minibus transport from Nenthead to start of walk at Alston.

Start Nenthead Mines Heritage Centre car park [NY 781 436]

Distance/duration/grade 5 miles (8km)/6hrs (inc. travel)/Moderate Cost £4 (inc. transport). Pay in advance

Age 11 years +







Fri 6 June 10.30am – 4pm A Lead Mining Legacy

Durham County Council

Explore the remains of the lead mines and smelt mills of the upper Derwent Valley and find out about the area's geology as you go. Start Blanchland village car park [NY 964 504]

Distance/duration/grade 7 miles (11km)/5.5hrs/Moderate Cost £2.50 per walker (no concessions), family ticket for £7.50 (2 adults and up to 3 children under 12). Pay on the day





















Important information



Wear suitable clothing





12noon – 5pm (Sat) **Q** 7.30pm – 9pm (Sat)

10.30am – 4pm (Sun)

Killhope Rocks - Family **Geology Weekend**

Friends of Killhope/Killhope Lead Mining Museum/The Russell Society/British Geological Survey/Durham University/Brian Young - Local Geologist/Dr Bob Symes

During the day on Saturday and Sunday, see some fabulous minerals from the North Pennines and learn about the minerals, geology and mining history of the area. Bring along rocks and minerals for our experts to identify in our 'Rocky Road Show'. On Saturday evening, enjoy a free illustrated talk in St John's Chapel on "Minerals of Northern England" by Dr Bob Symes. Families – don't miss 'Journeys All Over the World' (see below). Venues Killhope, the North of **England Lead Mining Museum** [NY 826 430], Saturday evening talk at Barrington Hall, St John's Chapel (behind the Town Hall), [NY 885 3791)

Cost FREE



⚠ No need to book – just turn up! Refreshments provided





Sat 7 June 10am - 4pm Journeys All Over the World

Weardale Community Partnership/Friends of

Killhope/Twisted Digits UK

Come and explore amazing journeys and stories from Weardale's mining past and join us for a day full of fun-packed family activities. Take part in a story trail, puppet making and Victorian dressing up with photos. Enjoy live music, an exhibition and short films made by local artists and children.

Venue Killhope, the North of England Lead Mining Museum [NY 826 430]

Distance/duration/grade ½ mile (1km)/1hr/Easy Cost Normal Killhope charges apply Age 3 – 10 years (under 5s must be accompanied by an adult)



A No need to book. Events will be running all day so just turn up and join in at any time! Dress to get messy!



Sun 8 June 10am – 1pm Plants and Rock on Widdybank Fell

Dr Margaret Bradshaw - Local Botanist

A walk along Widdybank Fell in the company of an expert botanist to explore the relationship between flora and the underlying geology. Start Cow Green Reservoir car

park [NY 811 309] Distance/duration/grade 2½ miles (4km)/3hrs/Easy

Cost FREE

Age Adults (16 years +)





⚠ Full hill walking kit. Knee-pads, notebook and hand lens would be useful if you have them



Sun 8 June 1pm – 4.30pm 💥 👸 All that Glitters is Not Gold – Kids' Spar Box Workshop

Killhope Lead Mining Museum

Draw your inspiration from the fabulous Victorian spar boxes on display at Killhope and then have a go yourself!

Venue Killhope, the North of **England Lead Mining Museum** [NY 826 430]

Cost £5 per child plus normal Killhope charges. Pay on the day

Age 5 - 12 years



⚠ No need to book – just turn up. Dress to get messy!

European Geoparks Week


The Northern Rocks Festival is part of European Geoparks Week, an annual summer celebration aimed at promoting the geology and landscapes of the 32 UNESCO European Geoparks. European Geoparks are places with outstanding geological heritage where this is being used to support

sustainable development. European Geoparks are part of a wider network of UNESCO Global Geoparks. For more details visit www.europeangeoparks.org and www.worldgeopark.org



North Pennines Pocket Guide 2008/09

This handy pocket guide is full of things to see and do in the North Pennines AONB and UNESCO European and Global Geopark. It's full of useful information to make your stay in this fantastic area an enjoyable one. Find out about what's special about the area and opportunities for walking, cycling, riding, wildlife-watching and visiting local attractions.

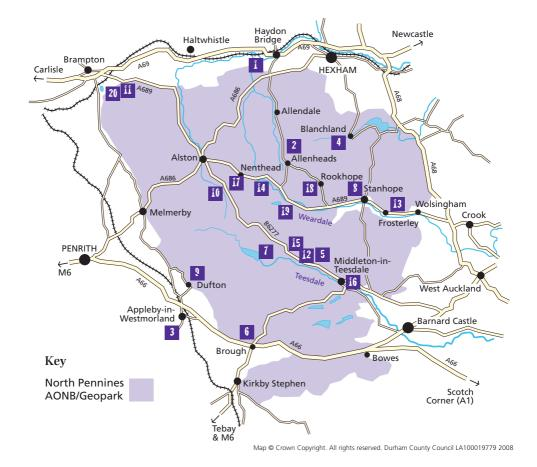


More Events and Activities!

As well as the Northern Rocks Festival we are also running AONB events between May and October 2008. Discover the area's stunning landscape, geology, archaeology and wildlife through guided walks, craft events, residential events, workshops and events for children. Look for details in the Pocket Guide.







Event venues

- Allen Banks NY 798 640
- 2 Allenheads NY 859 453
- 3 Appleby, Broad Street NY 685 204
- 4 Blanchland NY 964 504
- 5 Bowlees Visitor Centre NY 907 282
- 6 Brough NY 794 146
- 7 Cow Green Reservoir NY 811 309
- B Dales Centre, Stanhope NY 996 393
- 9 Dufton NY 689 249
- Garrigill NY 745 415

- Hallbankgate NY 580 596
- Hanging Shaw NY 867 298
- 13 Harehope Quarry NZ 038 365
- Killhope Lead Mining Museum NY 826 430
- Langdon Beck Youth Hostel NY 860 304
- i6 Middleton-in-Teesdale NY 947 255
- Nenthead Mines Heritage Centre NY 781 436
- **18** Rookhope NY 938 429
 - St John's Chapel Town Hall NY 885 379
- **20 Talkin Tarn Country Park** NY 544 592

Northern Rocks 2008, running between 24 May and 8 June, is the fifth annual festival of North Pennine geology and landscape. The two weeks are full of over 30 events and activities to help you discover the geological secrets of the North Pennines.

Join a themed walk and see the North Pennines through fresh eyes; sign up for a geological short break; 'touch the rock' with a qualified climbing instructor; explore old lead mines with expert guides; have a go at underground photography and try your hand at felt making!

We can provide the information contained in this publication in large print, different formats and other languages on request. Please call 01388 528801 for details.

The North Pennines AONB Partnership...

...is an alliance of 24 public, statutory and voluntary sector organisations. The AONB Partnership, through its Staff Unit, takes action to look after the natural beauty of the North Pennines and seeks to co-ordinate the efforts of others. It also raises awareness of the AONB's special qualities. The Staff Unit administers the UNESCO European and Global Geopark status for the AONB.

The North Pennines AONB Partnership holds a Gold GTBS Award for its corporate office and tourism activities.

The Northern Rocks Festival 2008 is an initiative of the

NORTH PENNINES AONB PARTNERSHIP

Working together for the North Pennines

and is being primarily supported by



along with





North Pennines AONB Partnership, Weardale Business Centre, The Old Co-op Building, 1 Martin Street, Stanhope, County Durham DL13 2UY tel: +44 (0)1388 528801 www.northpennines.org.uk email: info@northpenninesaonb.org.uk

